UROPEAN PARLIAMENT INTERGROUP

Seas, Rivers, Islands

Coastal Areas



European Commission

Coastal-Mapping Project

Work Package III

7 February 2017 BRUSSELS

Seas, Rivers, Islands Coastal Areas

IAMENT INTERGROUP

1295

CPMR

damien.perisse@crpm.org



Commission

Operational mapping

A focus on Interreg OP



Method

- Collection of the available documents:
 - Transnational Operational programmes
 - Cross-Border Operational Programmes
- Identification of the opportunities for coastal data and mapping. 2 categories:
 - Priorities directly related to coastal data and mapping (risk monitoring, erosion, seabed mapping, coastal mapping, ecosystem mapping, etc.)
 - Maritime priorities potentially implying a coastal mapping dimension.

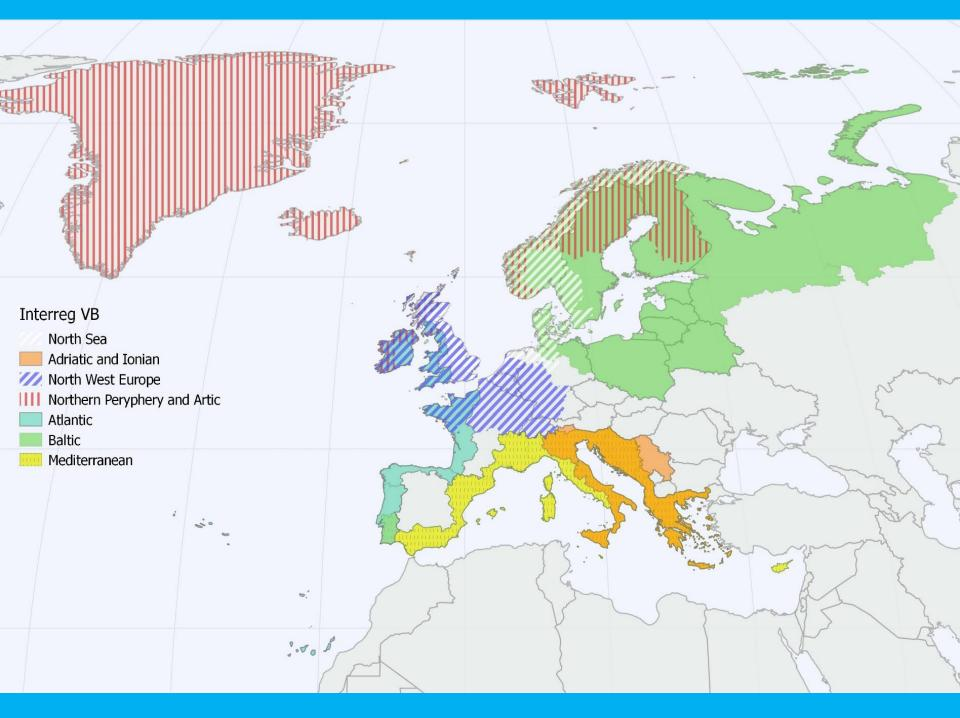


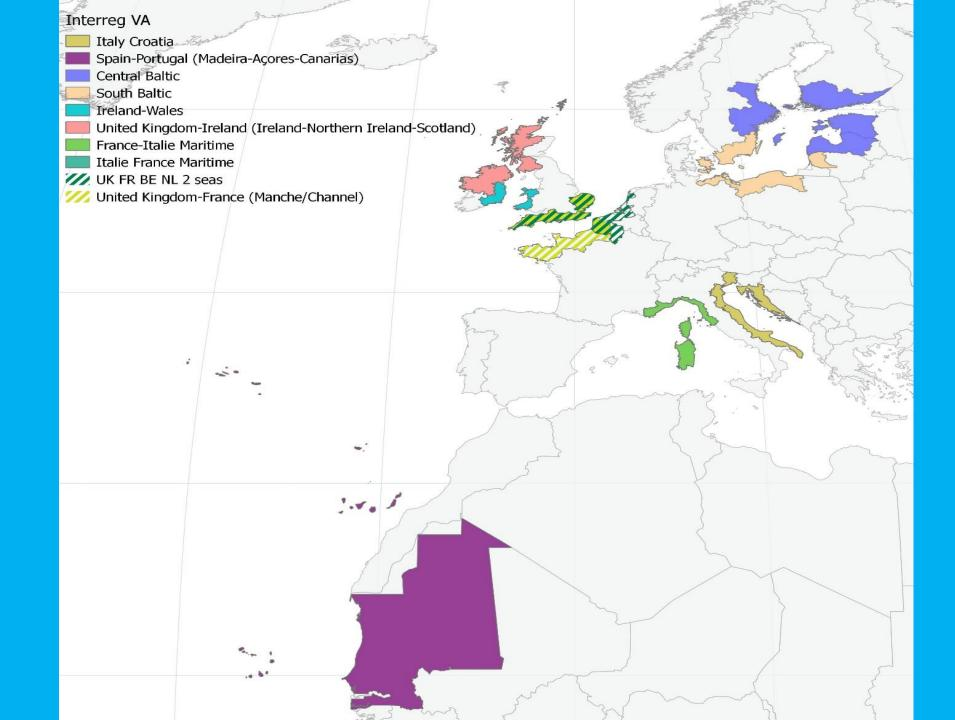


Result

- Development of 2 maps:
 - Map of <u>Transnational Programmes</u>
 - Map of <u>Cross-border Programmes</u>
- What does the analysis show?
 - Several Programmes offer opportunities for coastal mapping;
 - Various OPs can cover the same coastal area;
 - Different administrative bodies are involved in the same coastal areas depending on the eligibility of the Programme.
 - Coastal Bathymetric data can be included in various ways, identifying the opportunities of support demands a strong expertise

Mapping







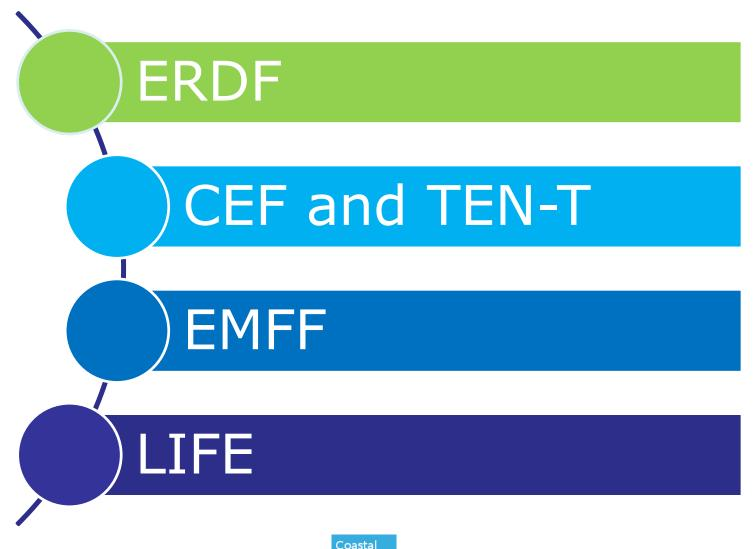
Commission

1295

Opportunities for coastal mapping



Other funding opportunities



Mapping



Needs for the future

Raise awareness about EU funding opportunities

Improve interoperability of data produced by EU funded projects

Coastal Mapping



Thank you

Coastal Mapping