EU Funding Opportunities Coastal Bathymetric Acquisition









Magnus Wallhagen Head of Production, Hydrographic Office





SMA Projects with Bathymetric Acquisition



Surveying for 2nd WW dumping site



Surveying for safe and efficient routes for seagoing public transport in Stockholm and Åland archipelago

The Iron Ore Port – Luleå Malmporten

Increased depth to Baltic Sea max in Bay of Bothnia - Luleå






Surveying for future navigation – Safety, Efficiency and Accuracy



A Historical Mapping of the Baltic Sea





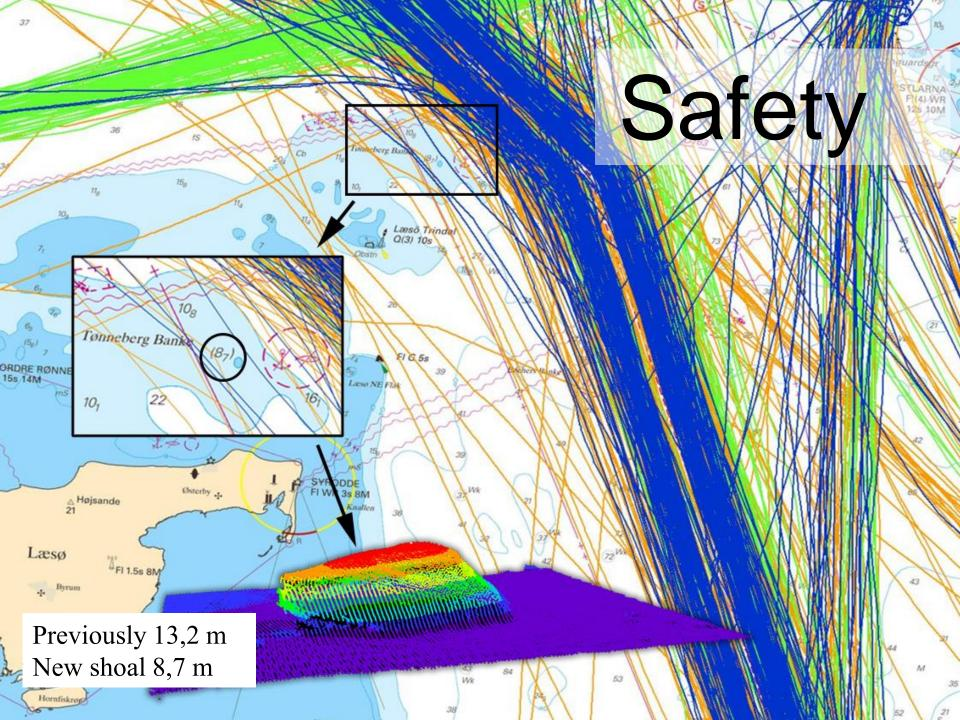


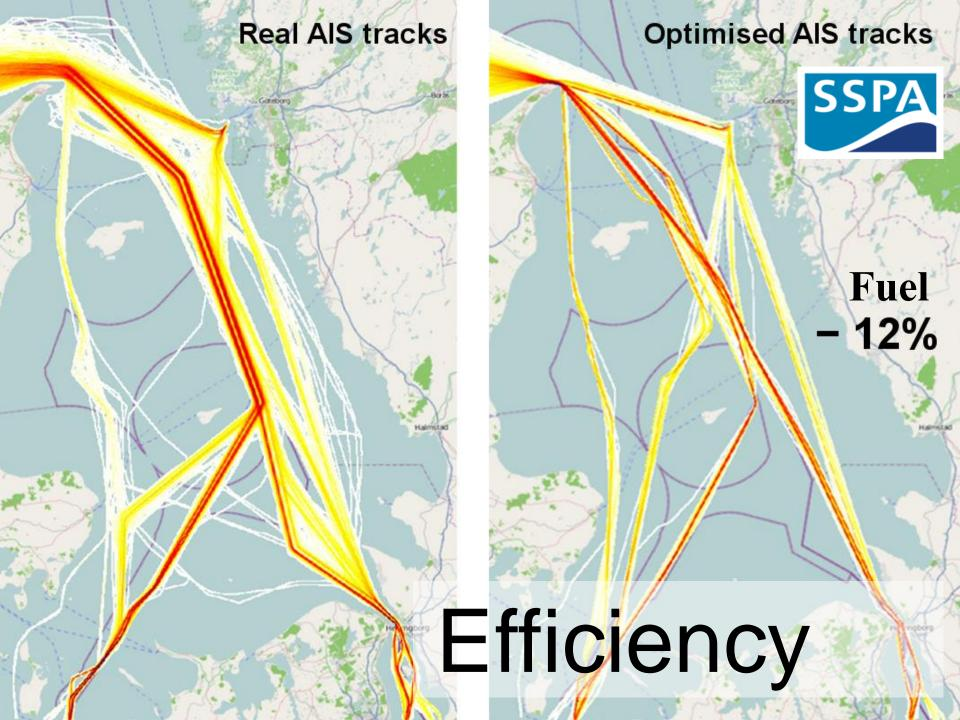




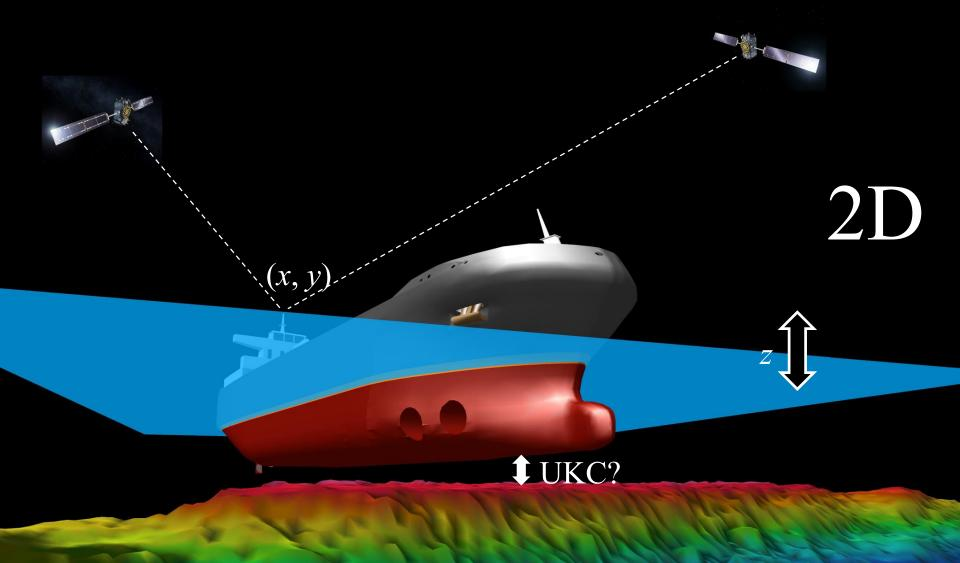








Accuracy



Bathymetric Acquisition – not just for shipping

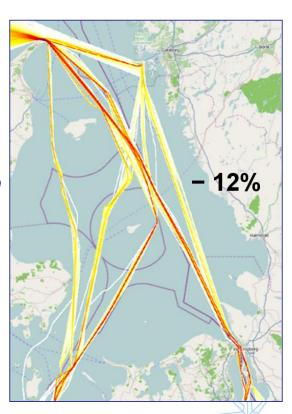


Reliable bathymetry provides basic knowledge for Blue Growth:

- Environmental mapping
- Environmental protection
- Marine spatial planning
- Climate change actions; protection, flooding prediction
- Efficient shipping
- **Tourism**
- Energy at sea; wind and wave
- **Fishing**
- Marine farms
- **Exploitation**
- Services developed by SMEs - job creation







Obstacles in existing Funding Programmes

- Hydrographic Surveying (bathymetric acquisition) is only mentioned in the CEF Motorways of the Seas programme
- You need to be very innovative in order to get a hydrographic surveying project approved
- Hydrographic Surveying is needed for many different stakeholders – There is no overall funding programme for mapping

EU is spending for funds on space projects then mapping its own coastal waters?

